## Variation

to the

County Donegal Development Plan 2018-2024

in respect of the

**TEN-T Priority Route Improvement Project, Donegal** 

(Variation No. 1)



Community, Development & Planning Services, 31<sup>st</sup> May 2021

## **Explanation of the Content of the Proposed Variation**

- The proposed variation to the County Donegal Development Plan 2018-2024 consists of both textual and mapping changes.
- The textual changes are set out in Section 1.0 Textural Changes.
- The mapping changes are set out in Section 2.2 Mapping Changes.

### **1.0 Textual Changes**

#### Note regarding the Text of the Proposed Variation.

The proposed variation column (shaded in grey and outlined in red) in the table below contains the text of the proposed variation to the County Donegal Development Plan 2018-2024. In this regard:

- New additional text to be inserted is shown in blue
- Existing text to be deleted is shown in red strikethrough
- Existing text to remain in the development plan is shown in black.

The other columns do not form part of the actual proposed variation.

Note: For ease of reference the TEN-T Priority Route Improvement Project, Donegal is hereafter sometimes abbreviated to 'TEN-T PRIPD' or 'the project'.

#### **Table 1: Textual Changes and Associated References**

Ref	Location in Plan	Type of Change	Proposed Variation
1.	Part A Chapter 1 Introduction and Vision Section 1.7 Page 9	Insert new objective	S-O-11 To progress and ultimately carry out/implement the TEN-T Priority Route Improvement Project, Donegal (TEN-T PRIF Donegal subject to the granting of the required statutory approvals for same and the terms and conditions of any such a
2.	Part A, Chapter 2, Section 2A Core Strategy 2A.7 Page 23	Amend text	The need for investment in new roads access and improvements to existing roads infrastructure within the county is a life of the Plan. Map No. 2A.1, the Core Strategy Map, demonstrates the relationship between the strategic transporta and demonstrates the importance of the onward and external connections through, for example, the- TEN-T Priority Ro T Network generally, the A5 Western Transport Corridor and A6 road projects, the TEN-T Network and in particula Letterkenny/ Lifford road. These onward and external connections and our focus on achieving the cross border commissential to economic growth. In addition, the benefits of the N4 (Dublin-Sligo) road redevelopment represent a strat County Donegal.
3.	Part A, Chapter 2, Section 2A.10 Core Strategy Objectives Page 26 And Part A Chapter 2B Section 2B.3	Amend text	<b>CS-O-9:</b> To coordinate and promote the delivery of key roads and access infrastructure (including the A5 Western Transport Priority Route Improvement Project, Donegal and improvements to the TEN-T network generally the Ten-T Netw Letterkenny/ Lifford road) with the other relevant authorities including partners in the North West Strategic Growth Partr Regional Assembly so as to result in effective strategic connections to and throughout the County.

Variation to the County Donegal Development Plan 2018-2024 in respect of the TEN-T Priority Route Improvement Project, Donegal (Variation No.1).

(IPD) as one of critical strategic importance to approvals (if granted).

a priority intervention to be sought through the tation framework and the settlement hierarchy Route Improvement Project, Donegal, the TENlar the Letterkenny Relief Road and the N14 mitments and delivery of these programmes is rategic and important piece of infrastructure to

ort Corridor and A6 road projects, the TEN-T twork, Letterkenny Relief Road and the N14 rtnership and within the Northern and Western

Ref	Location in Plan	Type of Change	Proposed Variation
	Page 34		
4.	Part B Chapter 5 Infrastructure 5.1.1 Background Page 77	Amend text	Donegal's strategic road network is identified on Map 5.1.2 and in the Core Strategy. It comprises Trans European Tran roads and a number of regional roads recognised by the Council as being of strategic importance as these roads facilita for the efficient movement of traffic between settlements within and outside of the County. <sup>22</sup> Currently the TEN-T Priority Donegal is at Constraints Stage / Route Selection. The Route Selection will be completed by Q2/Q3 2018 and upon add Alteration of the County Development Plan will be required. The new TEN-T Priority Route Improvement Project, Doneg 'historical project reserved corridors' currently within the County Development Plan as necessary, namely: • N13-N15 Ballybofey Stranorlar Bypass • N56 Letterkenny Relief Road • N14 Letterkenny to Lifford.
5.	Part B Chapter 5 Infrastructure 5.1.1 Background Page 77-78 (Located after text: <i>N14</i> <i>Letterkenny to Lifford</i> )	Insert new table and amend text	<ul> <li>The critical TEN-T network is comprised of the following National Primary Roads (refer Map 5.1.1): <ul> <li>The N15 road from Bundoran and on to Donegal Town and to Ballybofey/Stranorlar;</li> <li>The N13 Ballybofey/Stranorlar to Letterkenny to Bridgend road (and Derry via the A6); and</li> <li>The N14 Letterkenny to Lifford road (and Strabane via the A5).</li> </ul> </li> <li>These routes provide critical connectivity both: <ul> <li>To Dublin and the south-east (via the N14 and A5 roads); and to the broader North-West City Region area (with Strabane via the N14/A5 route); and</li> <li>Along much of the length of the County and to the south and the broader North-reat North-Western Regional Assent the N15 Ballybofey/Stranorlar to Lifford road, whilst not on the TEN-T network, is a National Primary Road and provides and the south-east (via the N4) via Enniskillen.</li> </ul> </li> <li>The N15 Ballybofey/Stranorlar to Lifford road, whilst not on the TEN-T network, is a National Primary Road and provides and the south-east (via the N4) via Enniskillen.</li> <li>The N56 National Secondary road serving the south, west and north-west and north of the County is a second critical el network. As well as providing a vital transport corridor for the residents and businesses of the area, the road also aligns tourism route.</li> <li>Finally, the Council also recognises the vital importance of the under-neted the sections of the Regional Road network is Road network including: <ul> <li>The R250, R252 and R251 routes connecting the west of the County with the centre and east;</li> <li>The R245 between Letterkenny and Ramelton Milford and connecting serving the Fanad and Rossgill peninsular.</li> <li>The short, but important, stretch of the R263 linking Killybegs and the N56 National Secondary road; and,</li> </ul> </li> <li>22 (*In December 2013 the European parliament adopted Regulation (EU) No.315/2013 on Guidelines for the transport-Network (Ten T), (amended in 2014 to include supplementary maps (EU) No.473/2014).</li></ul>

nsport Network roads (TEN-T), other National ate high volumes of vehicular traffic, allowing ty Route Improvement Project, Donegal loption of the preferred routes, a Material gal Route Corridors will supersede those

Derry via the N13/A6 route; and with

mbly area, and the Atlantic Corridor area (via

es another vital element of the strategic road acts the south east of the County to Dublin

element of the County's National Roads significantly with the Wild Atlantic Way

identified in Map 5.1.2 as part of the Strategic

as., respectively; and


e development of the Trans European elines set out that member states shall ons show the core network corridors of parts of the N13, N14 and N15 have also pan transport corridors giving access to

nsport Network (TEN-T) was adopted. The mely: 1) The Core Network: the most ean Regions including in Donegal the N13,

Ref	Location in Plan	Type of Change	Proposed Variation				
			N14 and most of the N15 nation border sections, increasing capa- changed the status of the TEN-T	city, and improv	ring safety as general prior	rities for the com	nprehensive network layer. In I
			• The R265-The regional re			· ·	
			Table 5.1 below details a numb continued upgrade and maintena			ent projects acro	ess the county that are identifi
			Table 5.1: Proposed Transpo	<del>rtation Impro</del>	<del>vement Projects as Ide</del>	ntified on Map	<del>)s</del>
			National Roads	TEN-T	Strategic Roads (other)	Letterkenny Strategic Netw	
			Letterkenny to Lifford (and A5 via Strabane) (Map 5.1.4)	<del>yes</del>	Buncrana Inner and Outer Relief Roads (Map 5.1.11)	Northern Bypass (Map 12.1B)	i
			N15/N13 Ballybofey/Stranorlar Bypass (Map 5.1.5)	<del>yes</del>	Muff Bypass (Map 5.1.12)	Western Bypass (Map 12.1B)	
			N14/N56 Letterkenny Relief Road/ Bonagee Link Road (Map 5.1.6)	<del>yes</del>	BallybofeyLinkRoadcontainedwithinSettlementFramework(Map 15.2)	Southern Bypass (Map 12.1B)	
			N <del>15 Lifford to</del> <del>Ballybofcy/Stranorlar</del> <del>(Map 5.1.7)</del>		Burnfoot         Bypass           contained         within           Settlement         Framework           (Map 15.25)	<del>Swilly Relief Roa</del> ( <del>Map 12.1B)</del>	<del>d.</del>
			N <del>56 Mountcharles to Inver (Map 5.1.8)</del>		Killybegs     Bypass       contained     within       Settlement     Framework       (Map 15.6)		
			N56 An Clochan Liath (Dungloe) to Glenties (Map 5.1.9)				
			N <del>56 Inver to Killybegs</del> <del>(Map 5.1.10)</del>				
			Table 5.1A below provides an ov	verview of all the	e components of the Strate	egic Road Netwo	ork:
			TABLE 5.1A – Strategic Roa	d Network (a	s shown on Map 5.1.2)		
			Strategic Road Network		Drideendreed		TENT Nichwork / Nichland
			N13 Ballybofey/Stranorlar to		Bridgend road		TEN-T Network / National
			N14 Letterkenny to Lifford ro				TEN-T Network / National
			N15 Bundoran to Ballybofey/	Stranoflar			TEN-T Network / National
			N3 Ballyshannon to Belleek	Lifford road			National Primary
			N15 Ballybofey/Stranorlar to		t and north of the Cause	th r	National Primary
			N56 Serving the south, west R250, R251 and R252 – cor				National Secondary Regional
			east R238, R240, R241 and R244	4 - serving the	Inishowen area		Regional
			R245 – Letterkenny and R peninsulas			and Rossgill	Regional
			R263 – section connecting K	illybegs and th	ne N56		Regional


emoving bottlenecks particularly in cross n December 2016 Regulation (EU) 2017/849

ified on maps, and that are in addition to the



Ref	Location in Plan	Type of Change	Proposed Variation		
			Regional Roads - Carrigans to Rossgier	Regional	
6.	Part B Chapter 5 Infrastructure 5.1.1 Background Page 77-78	Insert text	continued upgrade and maintenance of the local county road net		
			<ul> <li>improvement namely:</li> <li>Section 1 – N15/N13 Ballybofey/Stranorlar Urban Region.</li> <li>Section 2 – N56/N13 Letterkenny to Manorcunningham.</li> <li>Section 3 – N14 Manorcunningham to Lifford/Strabane/A5 Li Ref: 05.HA033 refers). Same may be incorporated (subject to Assessment and/or Compulsory Purchase) within the upcom</li> </ul>	negal which consists of and prioritises 3 key sections of the TEN- nk (Note: The N14/N15 to A5 link has been approved separately o compliance with the requirements relating to Environmental Imp ing TEN-T PRIPD process for Section 3, or otherwise progressed	by An Bord Pleanála in 2012 (ABP bact Assessment, Appropriate
			or appropriate. The preferred route corridors for those sections are now shown of		
			These preferred route corridors replace the historic reserved rou N14 Letterkenny to Lifford) previously detailed in this plan.	Letterkenny Relief Road, and the	
			<ul> <li>road network including improving journey time and journey time</li> <li>Safety: Reducing the frequency and severity of collisions/improvemental segregating strategic traffic from local traffic.</li> <li>Environmental: Reducing air pollution caused by congestive</li> <li>Quality of life: Reducing journey times, reducing traffic and cycling and public transport), providing new walking and cycl</li> <li>Enhancing Regional Accessibility: Improving accessibility</li> </ul>	al to successfully compete for inward investment by improving th	towns, villages and rural areas by s. ble transport modes (i.e. walking, health and education services. al public.
			<ul> <li>Economic Corridor Northwards by upgrading the N15/N13 line</li> <li>The "N15 Ballybofey Bypass", "N13/N14/N56 Letterkenny By all listed as priorities for investment within the National Develore</li> <li>It is an objective of the Regional Spatial and Economic Strate RPO 3.7.30 of said document refers).</li> <li>The project is fundamental to both the success of the North</li> </ul>	to the North West utilising routes such as the N14 and progressing k, is a National Strategic Outcome of the National Planning Fram pass and Dual Carriageway to Manorcunningham" and the "N14 opment Plan 2018-2027. The Northern and Western Regional Assembly Area to de West City Region and enhanced transport connectivity between I Planning Framework (NPO 45 and 46 of said document refers).	ework Project Ireland 2040. Manorcunningham to Lifford" are liver the project by 2028. (Objective Ireland and Northern Ireland, each orks including, but not restricted to,
			drainage, signage, construction compounds, borrow pits and dep		and the structures and bridges,

Ref	Location in Plan	Type of Change			
7.	Part B	Insert new	TABLE 5.1B: Proposed Transportation Improvement Projects Identified on M	and Listed Polow	
	Chapter 5 Infrastructure	table	PROJECT	MAP REFERENCE	
	5.1.1 Background		TEN-T Priority Route Improvement Project, Do		
	Page 78		N14 Manorcunningham to Lifford / Strabane / A5 Link	Map 5.1.4	
			N15/N13 Ballybofey / Stranorlar Urban Region	Map 5.1.5	
			N56/N13 Letterkenny to Manorcunningham	Map 5.1.6	
			NATIONAL	Map 3.1.0	
			N15 Lifford to Ballybofey/Stranorlar	Map 5.1.7	
			N56 Mountcharles to Inver	Map 5.1.8	
			N56 Inver to Killybegs	Map 5.1.10	
			N56 An Clochan Liath (Dungloe) to Glenties	Map 5.1.9	
			N14/N15 to A5 link (or as may be amended or incorporated, with or without		
			amendment or modification, within the TEN-T developments).	(Not mapped)	
			OTHER		
			Buncrana Inner and Outer Relief Road	Map 5.1.11	
			Muff Bypass	Map 5.1.12	
			Ballybofey Link Road	Map 15.2	
			Burnfoot Bypass	Map 15.25	
			Killybegs Outer Relief Road	Map 15.6	
			LETTERKENNY STRATEGIC NETWORK		
			Northern Strategic Relief Corridor	Map 12.1B & 12.3	
			Western Strategic Relief Corridor	Map 12.1B & 12.3	
			Southern Strategic Relief Corridor	Map 12.1B & 12.3	
			Eastern Strategic Relief Corridor	Map 12.1B & 12.3	
8.	Part B	Amend	Т-О-1		
	Chapter 5, 5.1.2 Objectives Page 77 And Part A Chapter 2B 2B.3 Restatement of Narrative, Objectives and	objective	<ul> <li>To deliver improvements to the Trans European Transport Network (TEN-T), (as required the Trans European Transport Network (TENen-T)") as part of the core and comprehensiv In this regard it is a specific objective of the Council to:</li> <li>a) Progress and ultimately carry out/implement the TEN-T Priority Route Improvement F to the granting of the required statutory approvals for same and the terms and condition</li> <li>b) Reserve the preferred route corridors of the TEN-T Priority Route Improvement Project the project and the ancillary facilities to service the same and not to permit other development out/implementation of the said project.</li> </ul>	e transport network of Irelan Project, Donegal as one of c ns of any such approvals (if t, Donegal as shown on map	
9.	Policies of Direct Relevance to the Border Dimension Part B Chapter 5, 5.1.2 Objectives Page 77	Insert New Objective	<b>T-O-1A</b> Should there be any ostensible or apparent conflict between, on the one hand, the herein providing for the development of the TEN-T Priority Route Improvement Pro Objectives, Policies and/or provisions of the development plan, those Objectives, F	ject, Donegal (TEN-T PR	



1315/2013 "Guidelines for the development of nd."

critical strategic importance to Donegal subject granted).

ps 5.1.4, 5.1.5, and 5.1.6 for the purposes of rs where such development may prejudice the

or provisions of the development plan IPD) and, on the other hand, any other hich provide for the development of the

Ref	Location in Plan	Type of Change	Proposed Variation
			TEN-T PRIPD shall take priority over all or any other provisions of the development plan and any such other p construed as subservient to and not in any material way contravening so much of the Objectives, Policies and development plan as provide for the development of the TEN-T PRIPD.
10.	Part B Chapter 5 Infrastructure 5.1.2 Objectives Page 79	Amend objective	<b>T-O-7</b> To protect the corridors and routes and acquire the lands necessary for transportation improvement projects as identified
11.	Part B Chapter 5 Infrastructure 5.1.2 Policies Page 79	Amend policy	<ul> <li>T-P-1: It is a policy of the Council to support and facilitate the appropriate development, extension and improvement of th Donegal in accordance with the Core Strategy and subject to environmental, safety and other planning consideration Council to:</li> <li>a) Progress and ultimately carry out/implement the TEN-T Priority Route Improvement Project, Donegal as one of crit to the granting of the required statutory approvals for same and the terms and conditions of any such approvals (if gr b) Reserve the preferred route corridors of the TEN-T Priority Route Improvement Project, Donegal as shown on maps the project and the ancillary facilities to service the same and not to permit other development within those corridors carrying out/implementation of the said project.</li> <li>c) Facilitate any development related to the TEN-T Priority Route Improvement Project, Donegal within lands zoned: <ul> <li>TEN-T PRIPD/Established Development.</li> <li>TEN-T PRIPD/Strategic Residential Reserve.</li> <li>TEN-T PRIPD/General Employment.</li> <li>TEN-T PRIPD/Amenity.</li> <li>TEN-T PRIPD/Amenity.</li> <li>TEN-T PRIPD/Acaal Environment.</li> <li>TEN-T PRIPD/Acaal Environment.</li> <li>TEN-T PRIPD/Acceation and Amenity.</li> <li>TEN-T PRIPD/Opportunity site.</li> </ul> </li> </ul>
12.	Part B Chapter 5 Infrastructure 5.1.3 Policies Page 82	Amend policy	T-P-24 Save to the extent necessary to allow for the provision of the TEN-T Priority Route Improvement Project, Donegal ilt is a established/historic railway corridors throughout the County primarily for strategic infrastructure provision (such as rail/ro recreational development. Along these corridors other uses shall not be considered. Where these corridors have already adjacent lands which could provide opportunities to bypass such an impediment and reconnect these routes for amenity protected for this purpose. However, in all instances, the over-riding objective shall be the provision of strategic infrastructure of strategic infrastructure.
13.	Part B Chapter 7 The Natural and Built Heritage 7.1.3 Policies Page 132	Amend policy	NH-P-10 Save to the extent necessary to allow for the provision of the TEN-T Priority Route Improvement Project, Donegal. ilt is significant stands of existing trees/hedgerows/woodlands, and seek increased planting of native trees where appropriate
14.	Part B Chapter 7 The Natural and Built Heritage 7.2.3	Amend policy	<b>BH-P-3</b> It is a policy of the Council to ensure retention of vernacular and/or historic structures (and parts of structures) not including their functional and decorative details, that are sensitive to traditional construction methods and materials are character or appearance of a structure and are in accordance with current conservation guidelines and best practice. sprovision of the TEN-T Priority Route Improvement Project, Donegal.

provisions or Objectives shall be read and ad provisions contained within this

ed in Table 5.1<mark>B</mark> above.

the TEN-T network (Map 5.1.1 refers) within ons. In this regard it is a specific policy of the

ritical strategic importance to Donegal subject granted).

os 5.1.4, 5.1.5, and 5.1.6 for the purposes of rs where such development may prejudice the

a policy of the Council to protect (road/greenway projects) and secondly for dy been compromised by development, ity purposes (walking/cycling) shall be ructure.

is a policy of the Council to retain and protect ate in new developments.

and do not have a detrimental impact on the save to the extent necessary to allow for the

Ref	Location in Plan	Type of Change	Proposed Variation
	Policies Page 136		
15.	Part B Chapter 7 The Natural and Built Heritage 7.2.3 Policies Page 136	Amend policy	<b>BH-P-4</b> It is a policy of the Council to ensure the repair, reuse and appropriate refurbishment of vernacular and/or historic buildir Structures, which make a positive contribution to the built heritage of the area including those as referred to on the Natio to the extent necessary to allow for the provision of the TEN-T Priority Route Improvement Project, Donegal.
16.	Part B Chapter 7 The Natural and Built Heritage 7.2.3 Policies Page 136	Amend policy	<b>BH-P-5</b> It is a policy of the Council to protect and preserve vernacular and/or historic industrial and maritime buildings not inclu Proposals for restoration or adaptive re-use should be facilitated subject to a full architectural assessment <del>,</del> save to the e the TEN-T Priority Route Improvement Project, Donegal.
17.	Part B Chapter 7 The Natural and Built Heritage 7.3.3 Policies Page 138	Amend policy	<ul> <li>AH-P-1 It is a policy of the Council to protect and enhance the integrity of Archaeological Monuments and their settings ar archaeological monuments included on the Record of Monuments and Places. Preservation by record shall only be con the principles of the Department of Arts, Heritage, Gaeltacht and the Islands publication entitled; 'Framework and Pri Heritage' can be satisfied.</li> <li>AH-P-1 It is a policy of the Council to:         <ul> <li>a) Protect and enhance the integrity of Archaeological Monuments and to secure the preservation in situ of all archaeol of Monuments and Places. Preservation by record shall only be considered in exceptional circumstances where Heritage, Gaeltacht and the Islands publication entitled; 'Framework and Principles for the Protection of Archaeological b) Protect the settings of such archaeological monuments save to the extent necessary to allow for the provision of the Donegal.</li> </ul> </li> </ul>
18.	Part B Chapter 7 The Natural and Built Heritage 7.3.3 Policies Page 139	Amend policy	<ul> <li>AH-P-3 It is the policy of the Council to protect the character, settings of and views from National Monuments and Recorded Monwould be considered to (visually or physically) intrude upon or inhibit the enjoyment of the amenities of these sites. </li> <li>AH-P-3 It is a policy of the Council to: <ul> <li>a) Protect the character of National Monuments and Recorded Monuments and to manage development which would be inhibit the enjoyment of the amenities of these sites.</li> <li>b) Protect the settings of and views from such archaeological monuments save to the extent necessary to allow for Improvement Project, Donegal. </li> </ul></li></ul>
19.	Part B Chapter 7 The Natural and Built Heritage 7.3.3 Policies	Amend policy	AH-P-4 It is the policy of the Council to protect where appropriate, the character and setting of any unrecorded archaeological ob AH-P-4 It is a policy of the Council to: a) Protect where appropriate, the character of any unrecorded archaeological object or site.



Ref	Location in Plan	Type of Change	Proposed Variation				
	Page 139		b) Protect the settings of Project, Donegal.	such archaeological objects or sites save to the extent necessary to allow for	the provisi		
20.	Part B Chapter 7 The Natural and Built Heritage 7.3.3 Policies Page 139	Amend policy	the Record of Monument and AH-P-5 It is a policy of the Council a) Protect and preserve and	<ul> <li>It is the policy of the Council to protect and preserve archaeological sites, their characters and settings which have be the Record of Monument and Places</li> <li>AH-P-5</li> <li>It is a policy of the Council to: <ul> <li>a) Protect and preserve archaeological sites and their characters which have been identified subsequent to the publication.</li> <li>b) Protect the settings of such archaeological sites save to the extent necessary to allow for the provision of the Donegal.</li> </ul> </li> </ul>			
21.	Part B Chapter 9 Tourism 9.2 Objectives Page 157	Amend objective	<b>TOU-O-11</b> To protect and enhance the built and historical heritage of the county (including structures on the RPS, NIAH, recorder sites) as an important element of the County's overall tourism product in accordance with, and to the extent provided f of this plan.				
22.	Part B Chapter 10 The Marine Resource and Coastal Management 10.3 Policies Page 168	Amend policy	<b>MRCM-P-7</b> It is a policy of the Council not to permit developments at locations at risk from coastal flooding in accordance with extent necessary to allow for the provision of the TEN-T Priority Route Improvement Project, Donegal.				
23.	Part C Chapter 12	Insert New Zoning					
	Letterkenny Table 12.2 Zoning Objectives in relation to Letterkenny Page 5	Objective as new row in table.	Zone TEN-T PRIPD/Established Development	ObjectiveTo conserve and enhance the quality and character of the area, to protect residential amenity and allow for development appropriate to the sustainable growth of the settlement and to provide for the development of the TEN-T Priority Route Improvement Project, Donegal subject to all relevant material planning considerations, all the policies of this Plan, relevant National/ regional policy/guidance including environmental designations and subject to the proper planning and sustainable development of the area			
24.	Part C	Insert New					
	Chapter 12 Letterkenny	Zoning Objective as	Zone	Objective			
	Table 12.2 Zoning Objectives in relation to Letterkenny Page 5	new row in table.	TEN-T PRIPD/Strategic Residential Reserve	To reserve land for residential development as a long term strategic landbank and to provide for the development of the TEN-T Priority Route Improvement Project, Donegal.			

sion of the TEN-T Priority Route Improvement

een identified subsequent to the publication of

cation of the Record of Monument and Places. e TEN-T Priority Route Improvement Project,

ded monuments, heritage towns and battlefield for, in the built heritage policies and objectives

the flooding policies of this Plan- save to the

Ref	Location in Plan	Type of Change	Proposed Variation		
25.	Part C Chapter 12 Letterkenny	Insert New Zoning Objective as	Zone	Objective	
	Table 12.2 Zoning Objectives in relation to Letterkenny Page 5	new row in table.	TEN-T PRIPD/General Employment	To reserve land for commercial, industrial and non- retail purposes and to provide for the development of the TEN-T Priority Route Improvement Project, Donegal.	
26.	Part C	Insert New			
	Chapter 12 Letterkenny	Zoning Objective as	Zone	Objective	
	Table 12.2 Zoning Objectives in relation to Letterkenny Page 5	new row in table.	TEN-T PRIPD/Open Space	To conserve and enhance land for formal and informal open space and amenity purposes, to make provision for new recreation, leisure and community facilities and to provide for the development of the TEN-T Priority Route Improvement Project, Donegal.	
27.	Part C Chapter 12 12.4.1.2 Page 32	Amend policy	LK-T-P-4: Rail Corridor It is the policy of the Council to ensure that the historic railway line, running parallel to the N14 Dry Arch roundabout to intact railway lines within the Plan area, shall remain free from development for possible future re-instatement within necessary to allow for the provision of the TEN-T Priority Route Improvement Project, Donegal.		
28.	Part C	Insert New		1	l
	Chapter 15 Settlement Frameworks	Zoning Objective as	LAND USE ZONE	OBJECTIVE	
	Table 15.2 Land Use Zoning Objectives related to Settlement Framework Maps Page 95	last row of table	TEN-T PRIPD/Amenity	To reserve and enhance land for formal and informal amenity and open space purposes, to make provision for new recreation, leisure and community facilities and to provide for the development of the TEN-T Priority Route Improvement Project, Donegal.	
29.	-	Insert New			
29.	Part C Chapter 15 Settlement Frameworks	Zoning	Zone	Objective	
L C S	Table 15.2LandUseZoningObjectivesrelatedtoSettlementFrameworkMapsPage 95		TEN-T PRIPD/Established Development	To conserve and enhance the quality and character of the area, to protect residential amenity, to allow for development appropriate to the sustainable growth of the settlement and to provide for the development of the TEN-T Priority Route Improvement Project, Donegal.	

# It to Port Road roundabout along with all other in the national rail network<del>, save to the extent</del>

Ref	Location in Plan	Type of	Proposed Variation		
Kei		Change	Froposed variation		
30.	Part C	Insert New			
	Chapter 15 Settlement Frameworks Table 15.2 Land Use Zoning Objectives related to Settlement Framework Maps Page 95	Zoning Objective	Zone	Objective	
			TEN-T PRIPD/ Opportunity Site	To reserve land for specific economic developments that are appropriate in terms of mix of use and compatibility with the wider area whilst recognising features of importance that are specific to the site and to provide for the development of the TEN-T Priority Route Improvement Project, Donegal.	
31.	Part C	Insert New			
	Chapter 15	Zoning Objective	Zone	Objective	
			TEN-T PRIPD/ Local Environment	To provide for limited one- off housing and small scale economic development so as to ensure the continued settlement pattern and sequential and transitional development of the towns through to rural areas and to provide for the development of the TEN-T Priority Route Improvement Project, Donegal.	
32.	Part C	Insert New			
	Chapter 15 Settlement Frameworks	Zoning s Objective	Zone	Objective	
	Table 15.2LandUseObjectivesrelatedtoSettlementFrameworkMapsPage 95		TEN-T PRIPD/ Recreation and Amenity	To reserve and enhance land for formal and informal open space and amenity purposes, and to make provision for new amenity and recreation facilities and to provide for the development of the TEN-T Priority Route Improvement Project, Donegal.	
33.	Part C	Insert New			
	Chapter 15 Settlement Frameworks	Zoning Objective	Zone	Objective	
	Table 15.2LandUseObjectivesrelatedtoSettlementFramework		TEN-T PRIPD/ Strategic Residential Reserve	To reserve land for residential development as a long term strategic landbank and to provide for the development of the TEN-T Priority Route Improvement Project, Donegal.	
	Maps Page 95				



## 2.1 List of Mapping Changes

• Section 2.1 contains a list of the mapping changes.

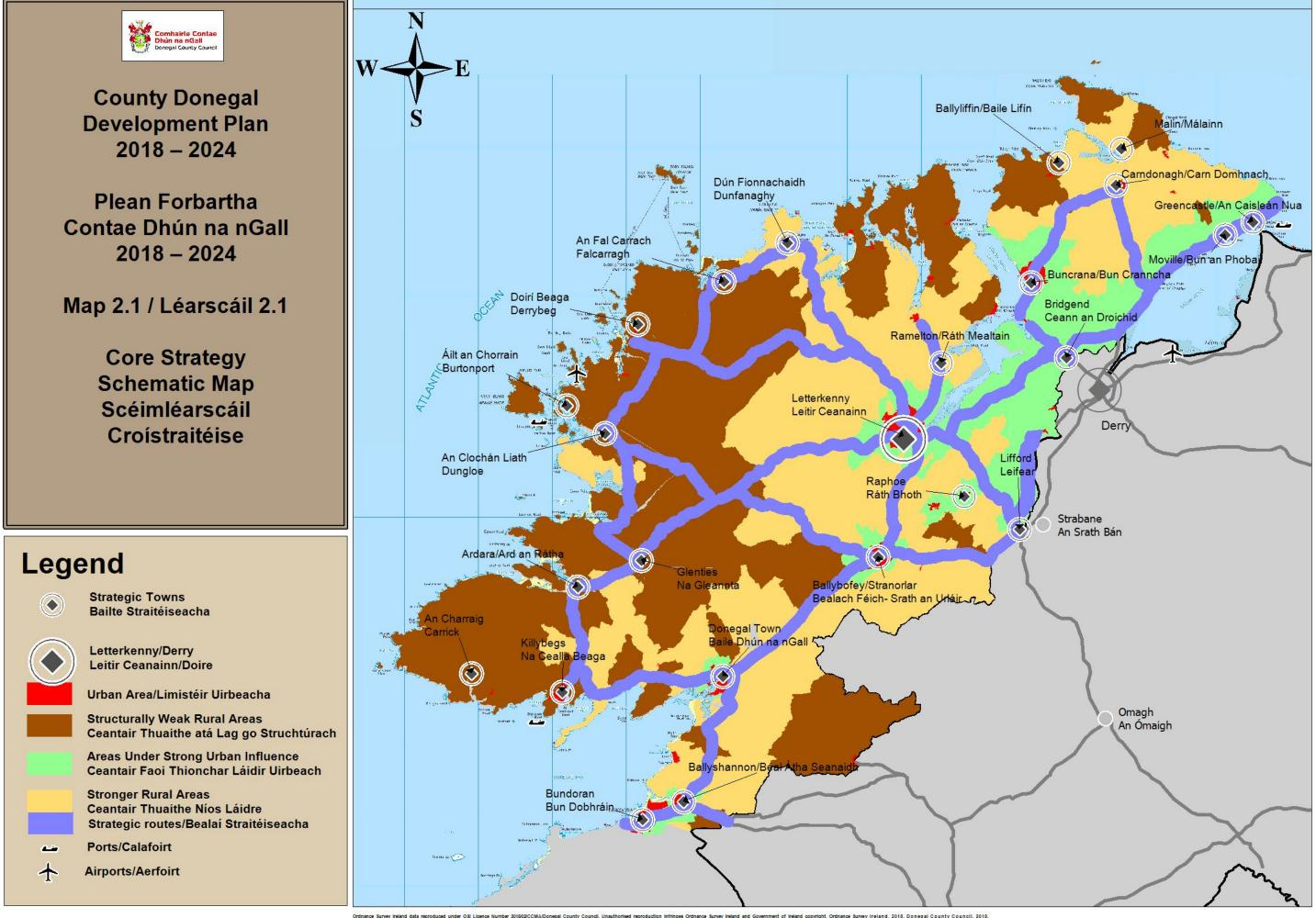
• The actual mapping changes are set out in the new maps in Section 2.2.

#### **Table 2: List of Mapping Changes**

Ref	Mapping Change
1.	Remove existing Map 2.1 Core Strategy Schematic and replace with new Map 2A.1 Core Strategy Schematic.
2.	Remove existing Map 5.1.1 Ten T Network and replace with new Map 5.1.1 TEN-T Network.
3.	Remove existing Map 5.1.2 Strategic Transport Network and replace with new Map 5.1.2 Strategic Transport Network
4.	Remove existing Map 5.1.4 Letterkenny to Lifford and replace with new Map 5.1.4 TEN-T Priority Route Improvement Project Section 3 N14 Manorcunninghan Lifford/Strabane/A5 Link.
5.	Remove existing Map 5.1.5 N13-N15 Ballybofey Stranorlar Bypass and replace with new Map 5.1.5 TEN-T Priority Route Improvement Project, Donegal Section N15/N13 Ballybofey/Stranorlar Urban Region.
6.	Remove existing Map 5.1.6 N56 Letterkenny Relief Road and replace with new Map 5.1.6 TEN-T Priority Route Improvement Project, Donegal Section 2 - N56/ Letterkenny to Manorcunningham.
7.	Remove existing Map 7.1.1 Scenic Amenity and replace with new Map 7.1.1 Scenic Amenity.
8.	Remove existing Map 12.1 B Letterkenny Land Use Zoning Map and replace with new Map 12.1 B Letterkenny Land Use Zoning Map.
9.	Remove existing Map 12.3 Letterkenny Transport Map and replace with new Map 12.3 Letterkenny Transport Map.
10.	Remove existing Map 15.2 Ballybofey-Stranorlar and replace with new Map 15.2 Ballybofey-Stranorlar
11.	Remove existing Map 15.17 Lifford and replace with new Map 15.17 Lifford



# 2.2 Mapping Changes



Ordnance Survey Ireland data reproduesde under OS Lleence Number 2018/02/CCMA/Donegal County Council. Unauthorieed reproduction intringee Ordnance Survey Ireland and Government of Ireland copyright. Ordnance Survey Ireland, 2018. Donegal County Council, 2018. Sonral de chuid Skuttohkereski Ordnale Eireann ama atlargeadh faci Uimhir Cheadunais SOE 2018/02/CCMA Comhairle Contae Dhùn na nGall. Má dheantar è eao a stairgeadh gan údaras, saroidh se colponeart Shuirbhéreacht Ordnaie Eireann agus Riatlas na hÉireann. Shuirbhér Comhairle Contae Dhùn na nGall, 2018


To be read in conjunction with relevant accompanying text contained in the front section of this appendix as well as other relevant objectives & policies of the CDP. Le Leamh I goomhar leis an teace abhartha tioniacain ata chun tosaigh sa chuid eeo den aguiein chomh maith le cuspoiri agus beartais abhartha elle sa PFC. Ireacht Ordnals Éireann, 2018.

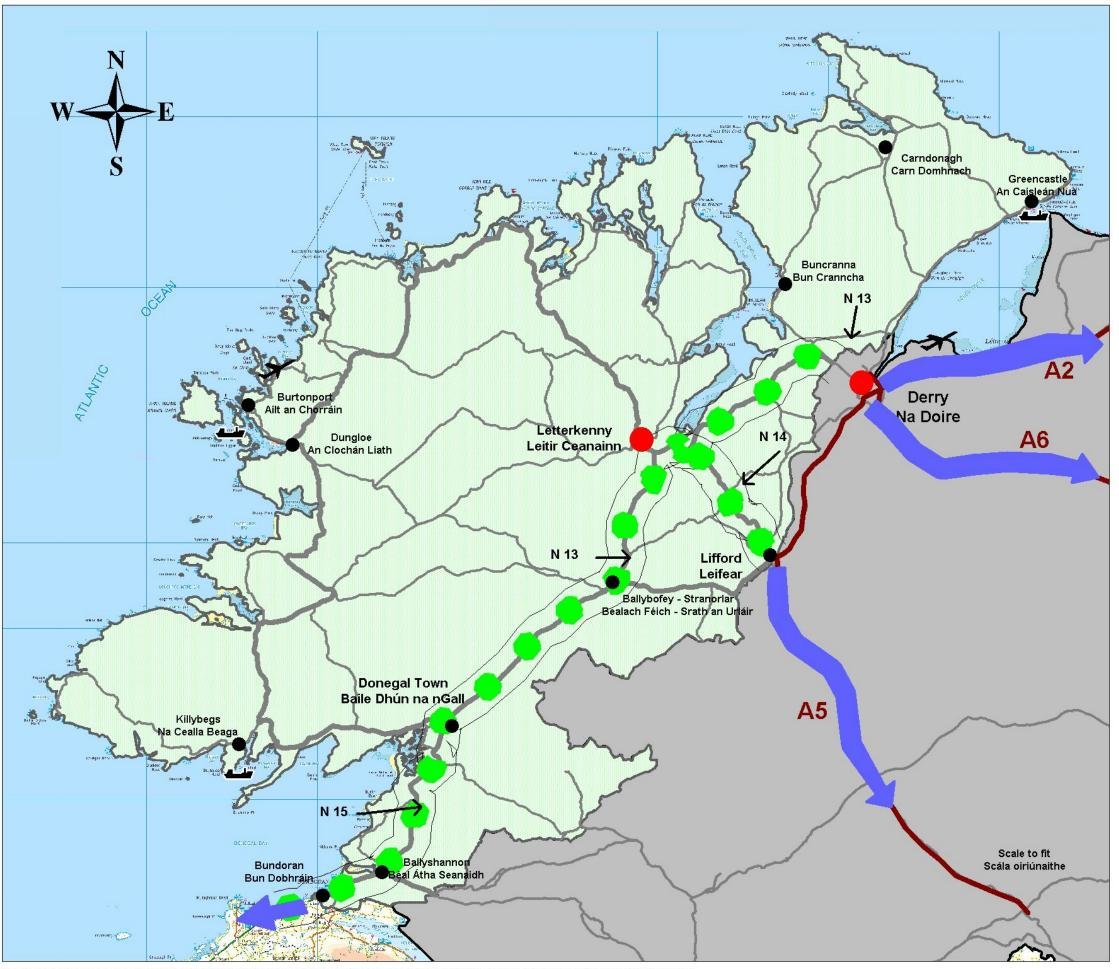


**County Donegal Development Plan** 2018 - 2024 **Plean Forbartha** Contae Dhún na nGall 2018 - 2024

> Map 5.1.1 Léarscáil 5.1.1

Existing **TEN-T Network Reatha TEN-T** Líonra

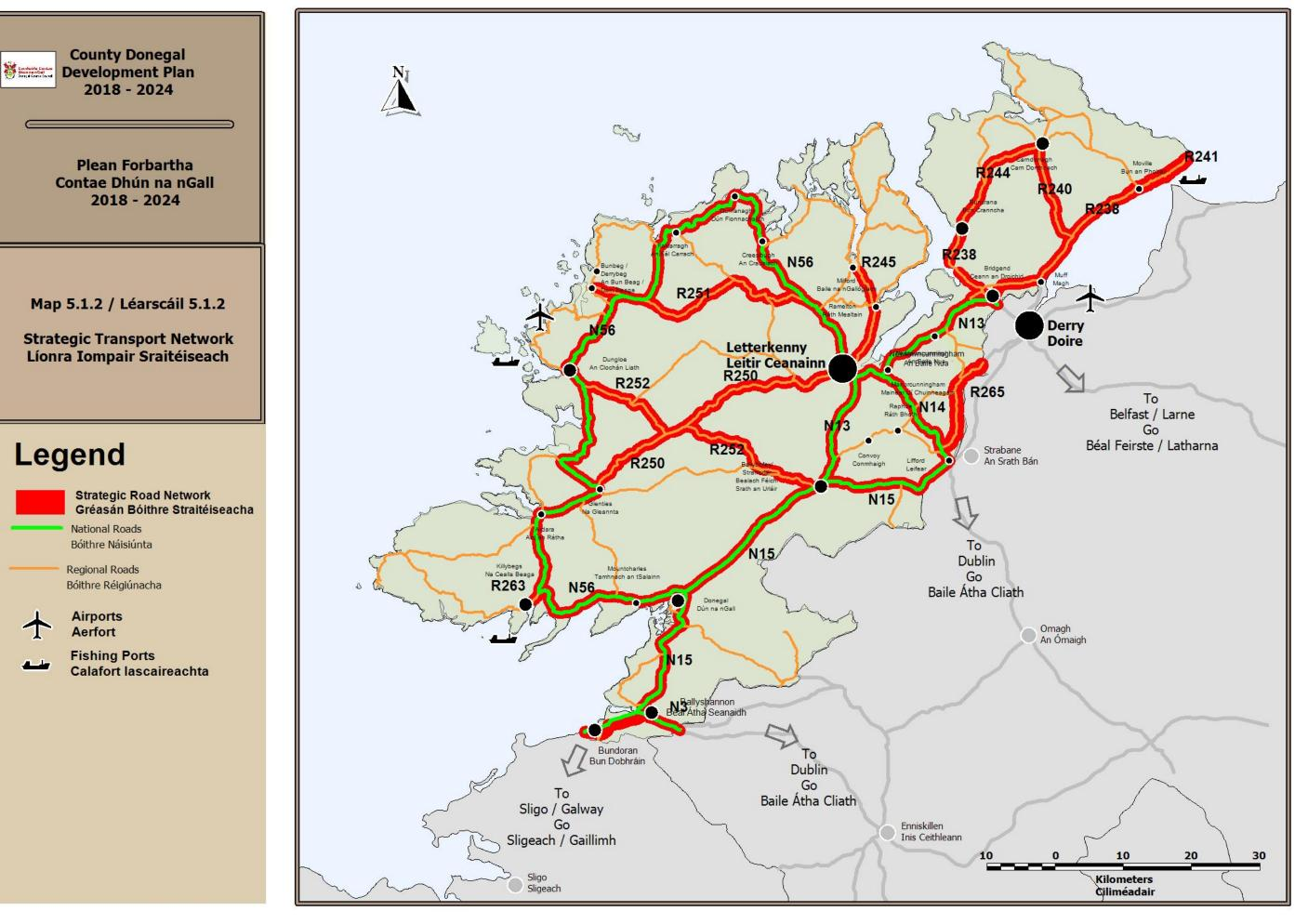




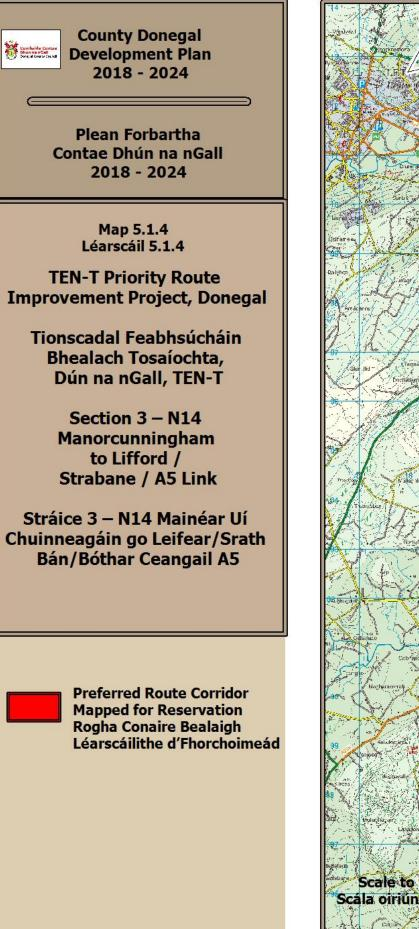
nance Survey leland and Government of heland copylight Ordnance Survey ireland, 2018. Donegal County Council, 2018. éanbar é leo a ablingeadh gan údarál, lafoldh le cólpcheart Shuirbhéireacht Ordnáil Breann agul Riabal na hBreann. Shuirbhéireacht Ordnáil Éireann, 2018. Ordnance Survey reland data reproduced under OSI Licenc Sonraf de chuid Shuirbhéireacht Ordnáli Breann ama atáir Comhairle Contae Dhún na nGail, 2018

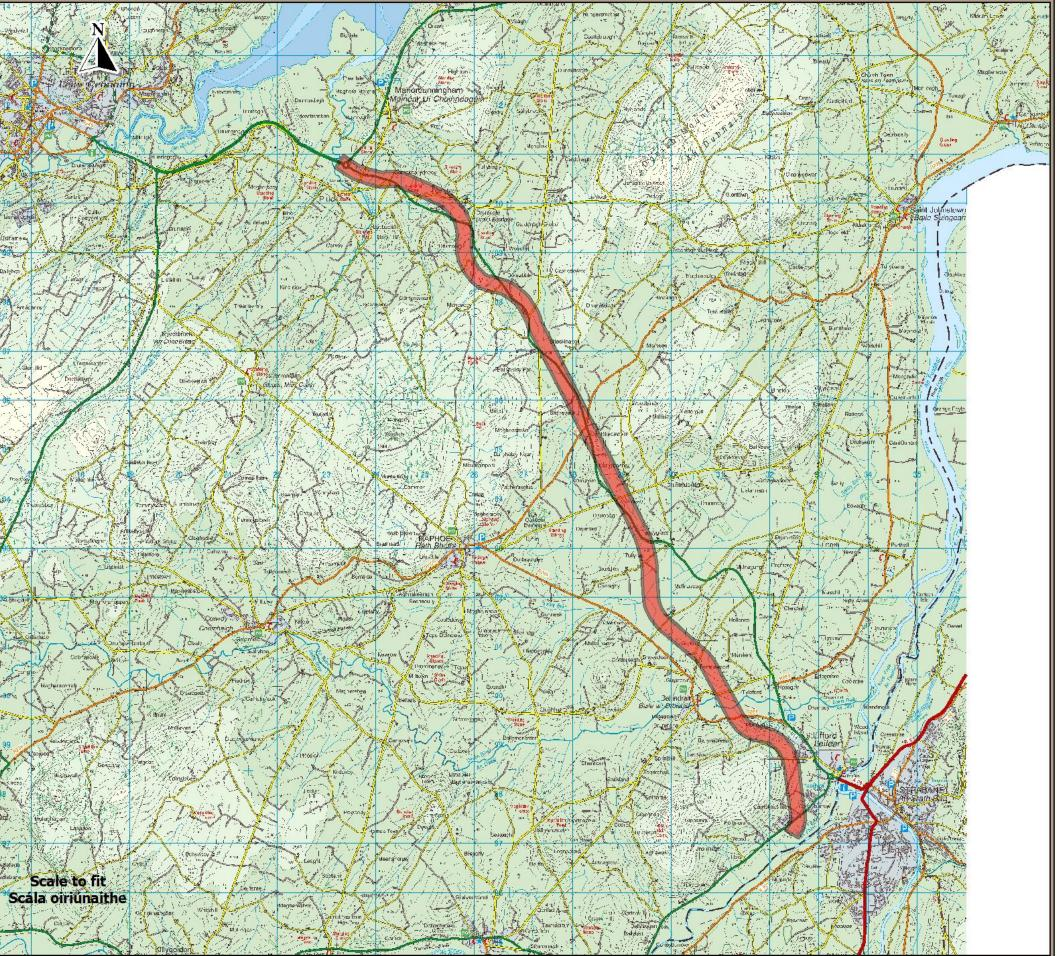
To be read in conjunction with relevant accompanying test contained in the front section of this appendic as well as other relevant objectives & policies of the CDP. Le Léamh I gcomhar leis an téacs abhartha tionlacain att chun tosaigh as chuid seo den aguisin chomh maith le cuspôint agus beartais abhartha eile sa PPC.

Foinse - Comhairle Chontae Dhún na nGall



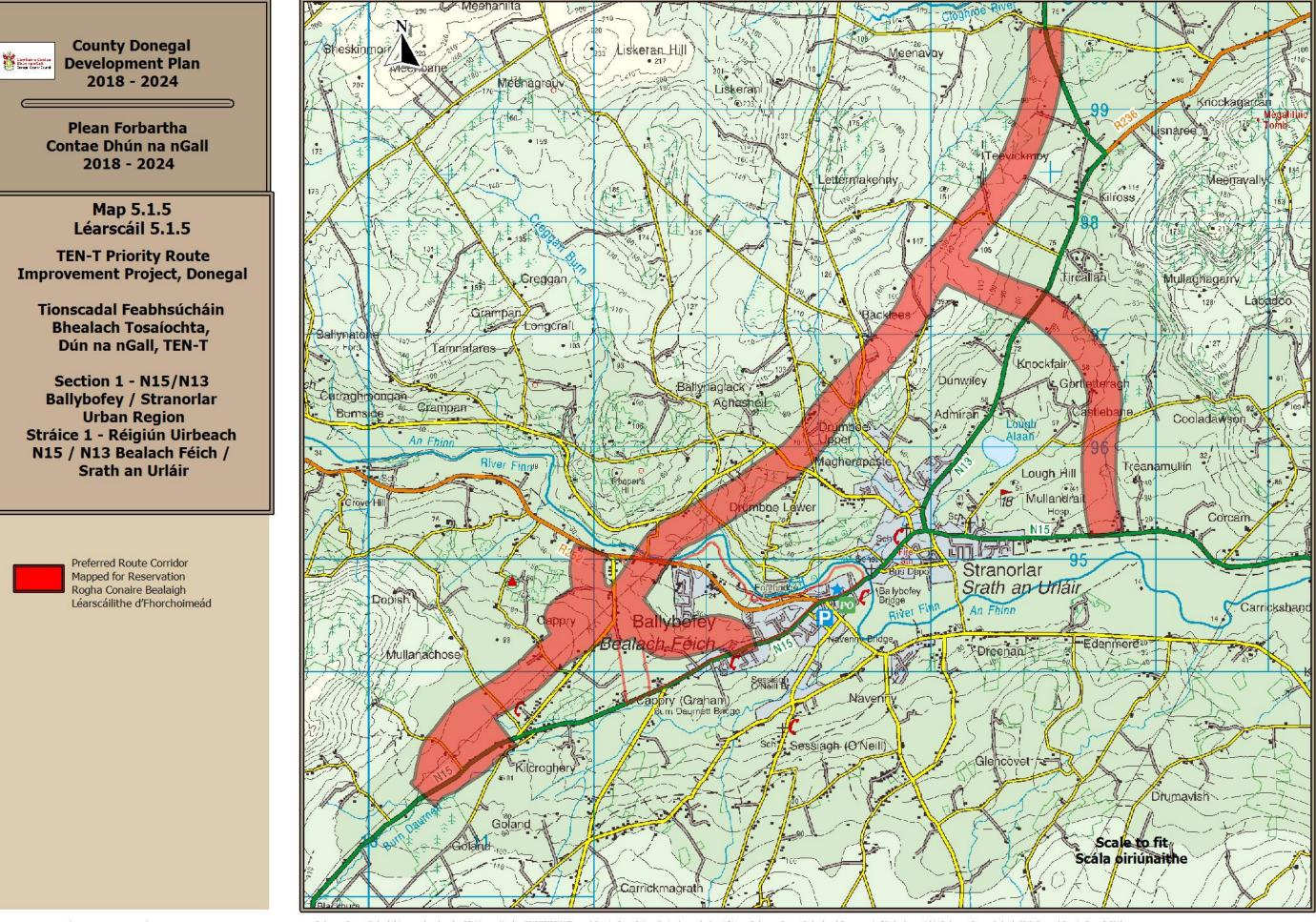
Source - Donegal County Council Foinse - Comhairle Chontae Dhún na nGall Ordnance Survey Ireland data reproduced under OSI Licence Number 2018/02/CCMA/Donegal County Council, Unauthorised reproduction infringes Ordnance Survey Ireland and Government of Ireland copyright. Ordnance Survey Ireland, 2018. Donegal County Council, 2018. Sonraí de chuid Shuirbhéireacht Ordnáis Éireann arna atáirgeadh faoi Uimhir Cheadúnais SOÉ 2018/02/CCMA Comhairle Contae Dhún na nGall. Má dhéantar é seo a atáirgeadh gan údarás, sáróidh sé cóipcheart Shuirbhéireacht Ordnáis Éireann agus Rialtas na hÉireann. Shuirbhéireacht Ordnáis Éireann, 2018. Comhairle Contae Dhún na nGall, 2018





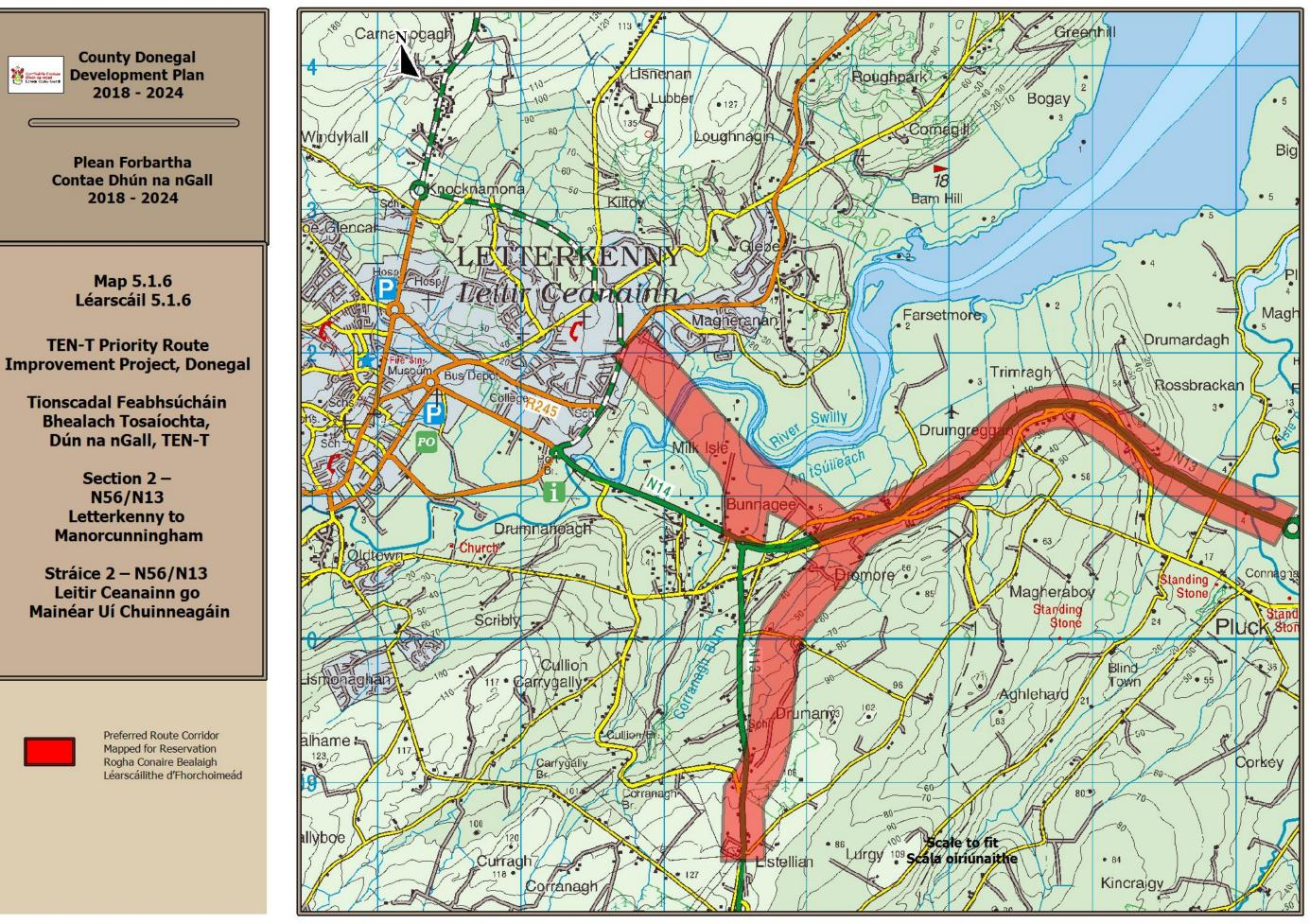
16

Source - Donegal County Council Foinse - Comhairle Chontae Dhún na nGall Ordnance Survey Ireland data reproduced under OSi Licence Number 2018/02/CCMA/Donegal County Council. Unauthorised reproduction infringes Ordnance Survey Ireland and Government of Ireland copyright. Ordnance Survey Ireland, 2018. Donegal County Council, 2018. Sonrai de chuid Shuirbhéireacht Ordnáis Éireann arna atáirgeadh faoi Uimhir Cheadúnais SOÉ 2018/02/CCMA Comhairle Contae Dhún na nGall. Má dhéantar é seo a atáirgeadh gan údarás, sáróidh sé cóipcheart Shuirbhéireacht Ordnáis Éireann agus Rialtas na hÉireann. Shuirbhéireacht Ordnáis Éireann, 2018. Comhairle Contae Dhún na nGall, 2018



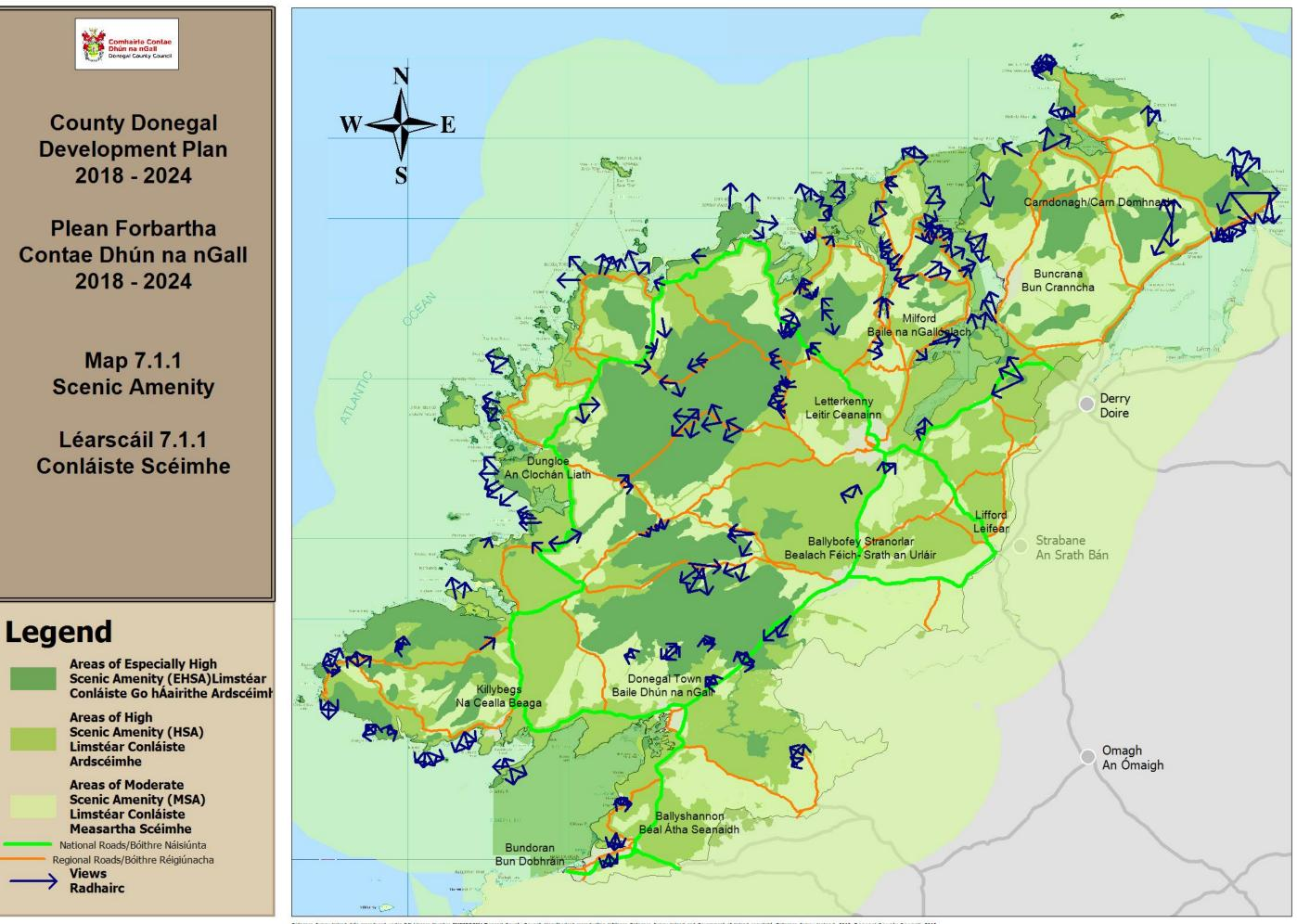
17

Source - Donegal County Council Foinse - Comhairle Chontae Dhún na nGall Ordnance Survey Ireland data reproduced under OSi Licence Number 2018/02/CCMA/Donegal County C Sonraí de chuid Shuirbhéireacht Ordnáis Éireann arna atáirgeadh faoi Uimhir Cheadúnais SOÉ 2018/02/( Comhairle Contae Dhún na nGall, 2018 Council. Unauthorised reproduction infringes Ordnance Survey Ireland and Government of Ireland copyright. Ordnance Survey Ireland, 2018. Donegal County Council. 2018. CCMA Comhairle Contae Dhún na nGall. Má dhéantar é seo a atáirgeadh gan údarás, sáróidh sé cóipcheart Shuirbhéireacht Ordnáis Éireann agus Rialtas na hÉireann. Shuirbhéireacht Ordnáis Éireann, 2018.



18

Source - Donegal County Council Foinse - Comhairle Chontae Dhún na nGall Ordnance Survey Ireland data reproduced under OSI Licence Number 2018/02/CCMA/Donegal County Council. Unauthorised reproduction infringes Ordnance Survey Ireland and Government of Ireland copyright. Ordnance Survey Ireland, 2018. Donegal County Council, 2018. Sonraí de chuid Shuirbhéireacht Ordnáis Éireann arna atáirgeadh faoi Uimhir Cheadúnais SOÉ 2018/02/CCMA Comhairle Contae Dhún na nGall. Má dhéantar é seo a atáirgeadh gan údarás, sáróidh sé cóipcheart Shuirbhéireacht Ordnáis Éireann agus Rialtas na hÉireann. Shuirbhéireacht Ordnáis Éireann, 2018. Comhairle Contae Dhún na nGall, 2018



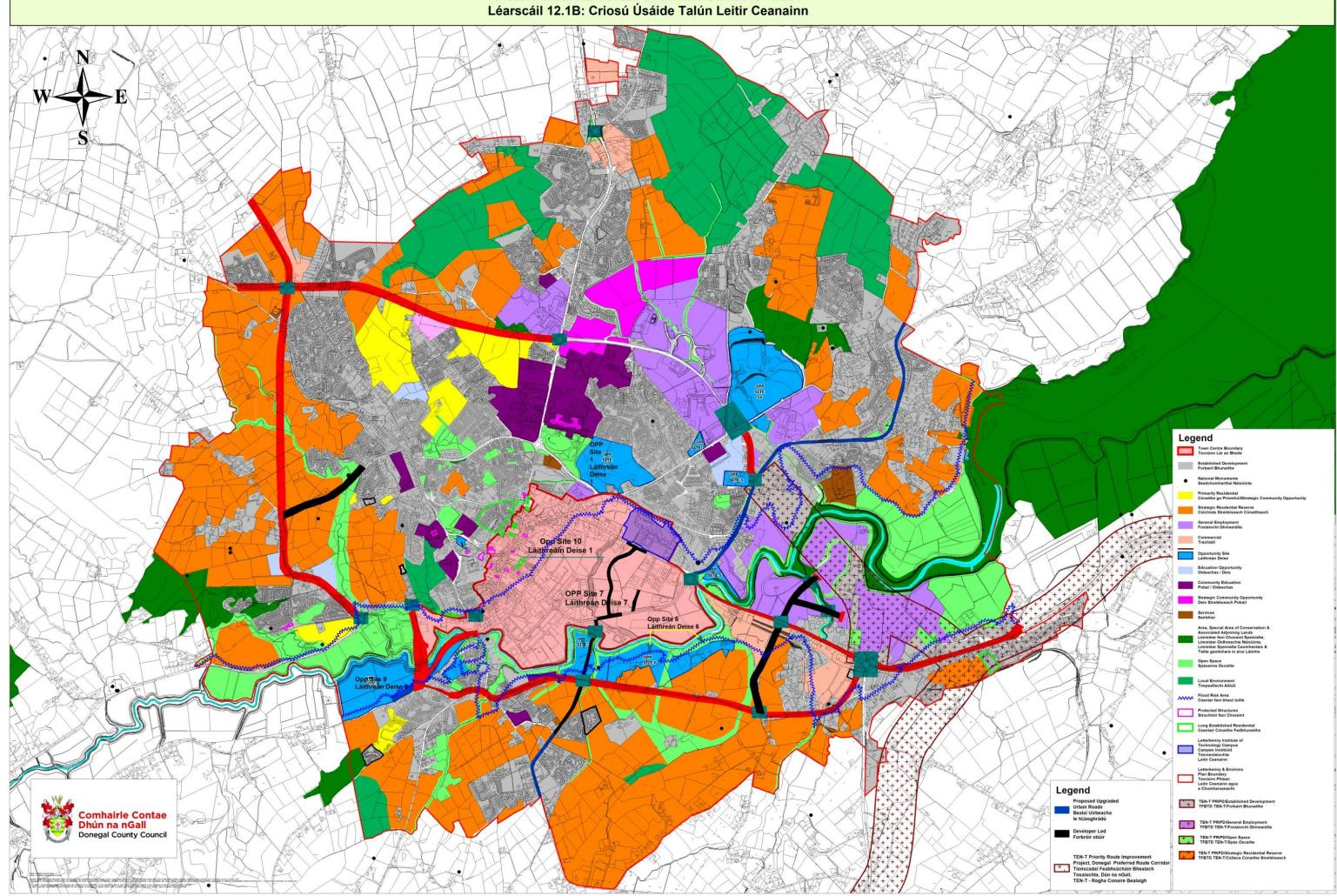
Source - Donegal County Council Foinse - Comhairle Chontae Dhún na nGall

ment of Ireland copyright. Ordnance Survey Ireland, 2018. Donegal County Council, 2018. aso a atairgeadh gan ùdaras, sàroidh sé colpcheart Shuirbhéireacht Ordnáis Éireann agus Rialtas na hÉireann. Shuirbhéireacht Ordnáis Éireann, 2018.

cain atá chun tosaíon sa chuid seo den aculain chomh maith le cusodirí acus beartais ábhartha eile sa PFC

19

# County Donegal Development Plan 2018 - 2024 Map 12.1 B Letterkenny Land Use Zoning Map Plean Forbartha Contae Dhún na nGall 2018 - 2024





County Donegal Development Plan 2018 - 2024

Plean Forbartha Contae Dhún na nGall 2018 - 2024

Map: 12.3 Letterkenny Transport Map Léarscáil: 12.3 Léarscáil Transport Leitir Ceanainn

#### **LEGEND/Eochair Eolais**



Plan Boundary Teorainn an Phlean



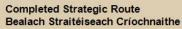
TEN-T Priority Route Improvement Project, Donegal. Section 2 - N56/N13 Letterkenny to Manorcunningham preferred route corridor. Tionscadal Feabhsúcháin Bhealach Tosaíochta , Dún na nGall, TEN-T Stráice 2 – N56/N13 Leitir Ceanainn go Mainéar

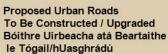


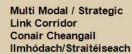
Developer Led Forbróir-threoraithe



Strategic Road Corridor Conair Bhealaigh Straitéiseach







Junction & Bridge Reserve

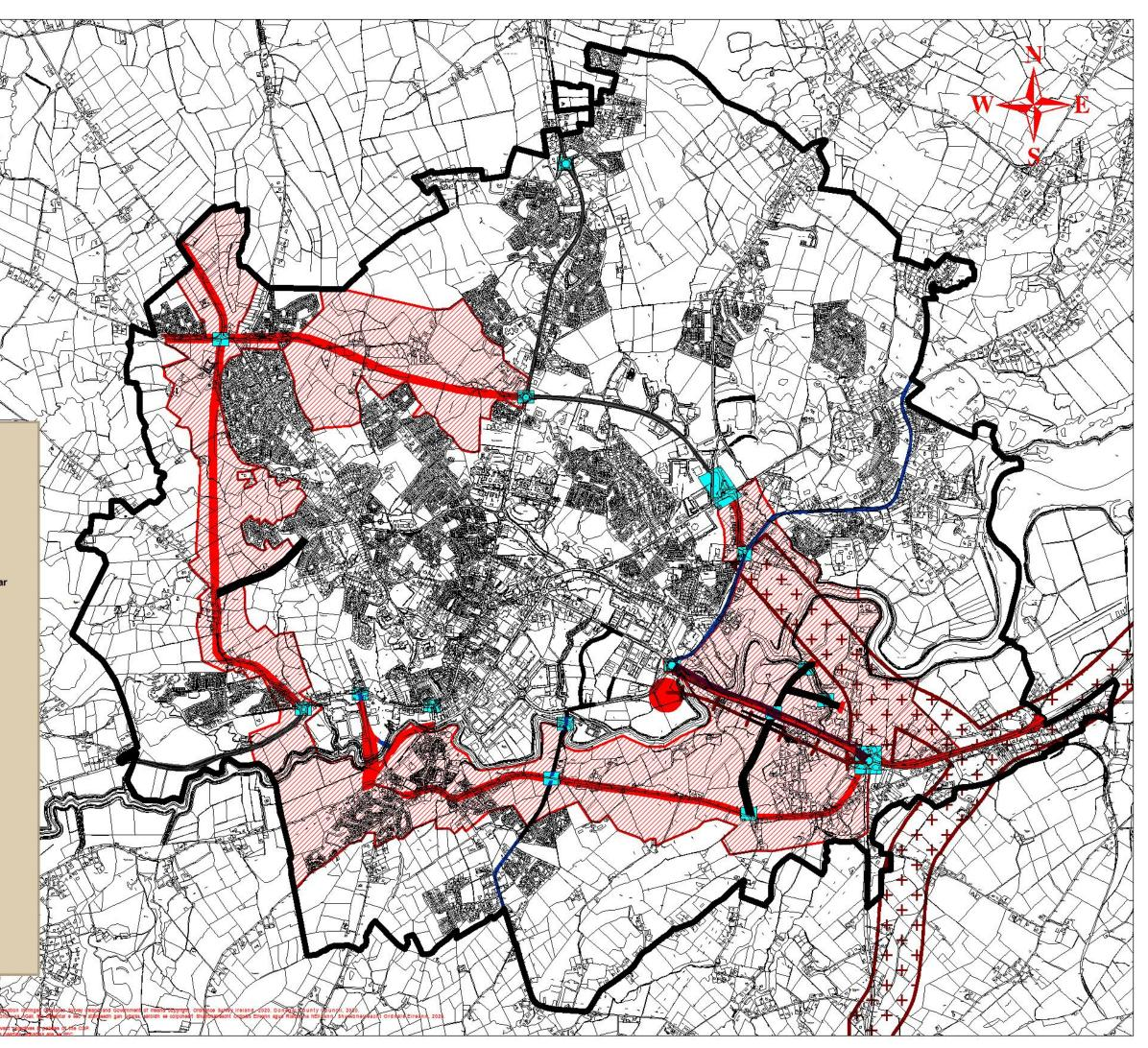


Cúltaca Acomhail Droichid

Lands Subject To Special Planning Requirement Tailte faoi réir Riachtanas Speisialta Pleanála

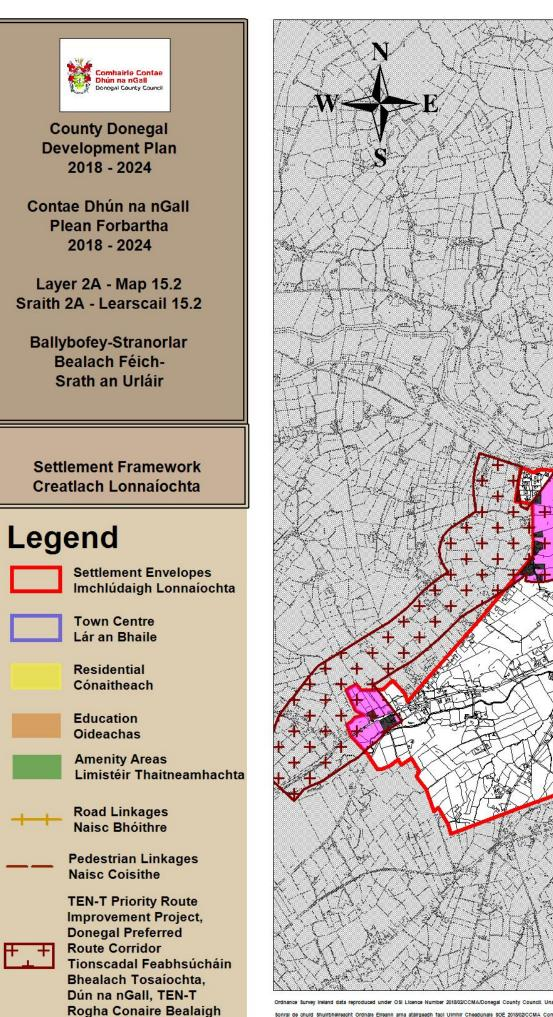
Transport Interchange Hub Mol Acomhail Iompair

Rail Corridor Conair Iarnróid



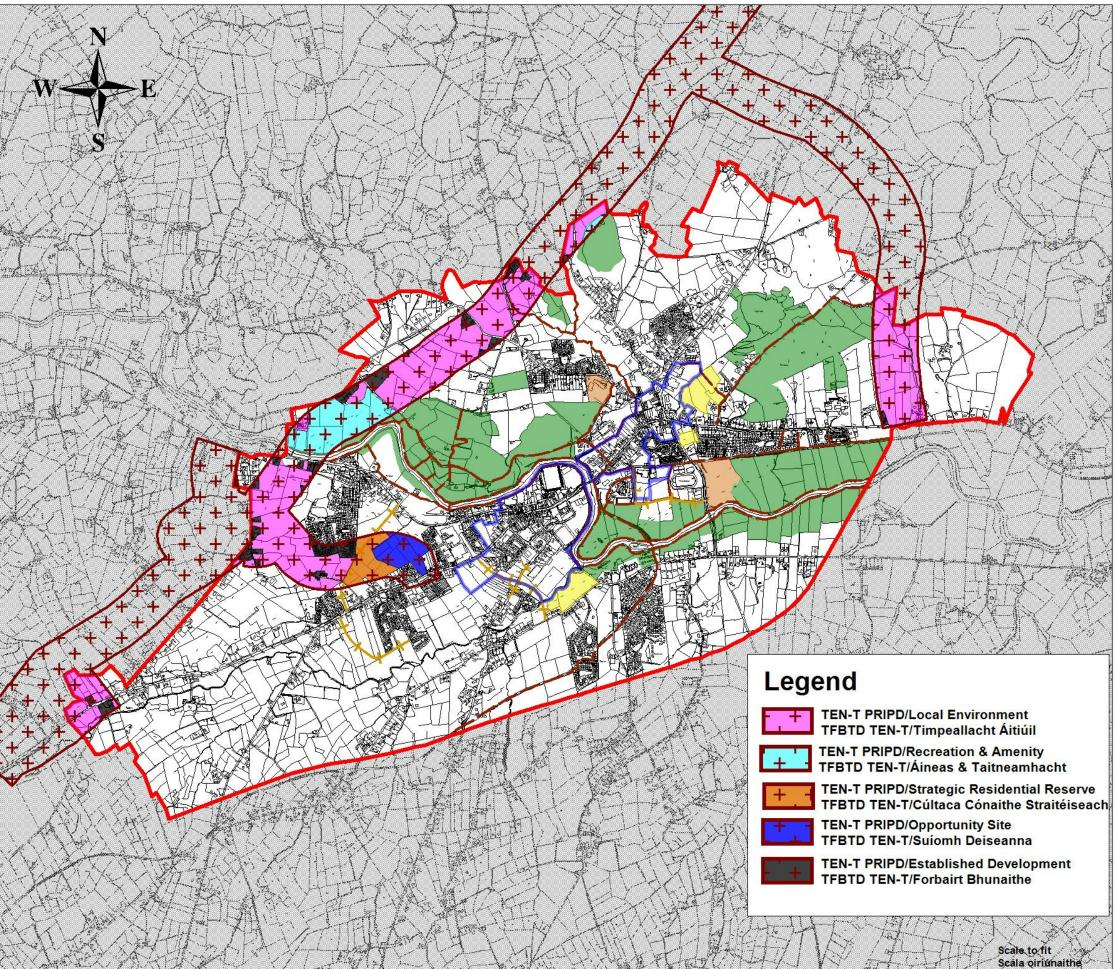
21

Foinst Control Council Foinst Council



Source - Donegal County Council

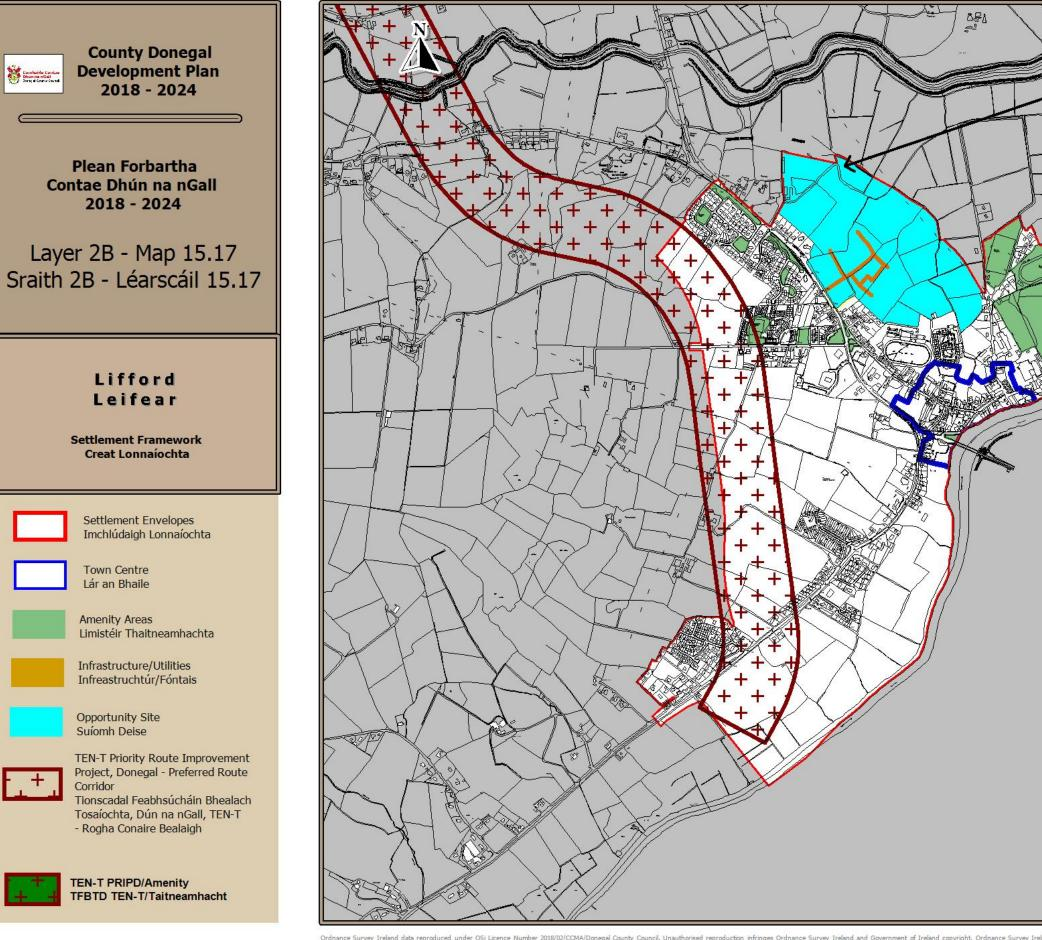
Foinse - Comhairle Chontae Dhún na nGall



22

reland copyright. Ordnance Survey Ireland, 2018. Donegal County Council, 2018. unale SOE 201802/CCMA Comhairle Contae Dhun na nGall. Mà dheantar e eeo a atairgeadh gan udaras, saroidh eé odipcheart Shuirbheireacht Ordnais Eireann agus Rialtas na hEireann. Shuirbheireacht Ordnais Eireann, 2018.

t contained in the front section of this appendix as well as other relevant objectives & policies of the CDF acain atá chun tosaigh sa chuid seo den aguisin chomh maith le cuspóirí agus beartais ábhartha eile sa PFC



Ordnance Survey Ireland data reproduced under OSi Licence Number 2018/02/CCMA/Donegal Council. Unauthorised reproduction infringes Ordnance Survey Ireland and Government of Ireland copyright. Ordnance Survey Ireland, 2018. Sonraí de chuid Shuirbhéireacht Ordnáis Éireann arna atáirgeadh faoi Uimhir Cheadúnais SOÉ 2018/02/CCMA Comhairle Contae Dhún na nGall. Má dhéantar é seo a atáirgeadh gan údarás, sáróidh sé cóipcheart Shuirbhéireacht Ordnáis Éireann agus Rialtas na hÉireann. Shuirbhéireacht Ordnáis Éireann, 2018. Comhairle Contae Dhún na nGall. Má dhéantar é seo a atáirgeadh gan údarás, sáróidh sé cóipcheart Shuirbhéireacht Ordnáis Éireann agus Rialtas na hÉireann. Shuirbhéireacht Ordnáis Éireann, 2018. Comhairle Contae Dhún na nGall. Má dhéantar é seo a atáirgeadh gan údarás, sáróidh sé cóipcheart Shuirbhéireacht Ordnáis Éireann agus Rialtas na hÉireann. Shuirbhéireacht Ordnáis Éireann, 2018.

To be read in conjunction with relevant accompanying text contained in the front section of this appendix as well as other relevant objectives & policies of the CDP, Le Léamh i gcomhar leis an téacs ábhartha tionlacain atá chun tosaigh sa chuid seo den aguisín chomh maith le cuspóirí agus beartais ábhartha eile sa PFC.

Source - Donegal County Council Foinse - Comhairle Chontae Dhún na nGall The Opportunity Site has potential for a mixed use development including proposals of an economic and employment generating nature. A masterplan for the overall broad layout of land use types within the site shall be required and all other objectives and policies of this plan shall apply.

23

D'fhéadfaí leas a bhaint as an Láithreán Deise do chineálacha éagsúla forbartha, lena n-áirítear tograí a bhaineann le borradh a chur faoi chúrsaí eacnamaíochta agus fostaíochta. Beidh gá le máistirphlean chun na cineálacha úsáide talún laistigh den láithreán a leagan amach agus beidh feidhm ag cuspóirí agus polasaithe uile eile an phlean seo.

#### Scale to fit Scála oiriúnaithe